FREMONT SQUARE

±14,800 SF AVAILABLE FOR SUBLEASE

920 N. VENTURA ROAD, OXNARD, CA 93030



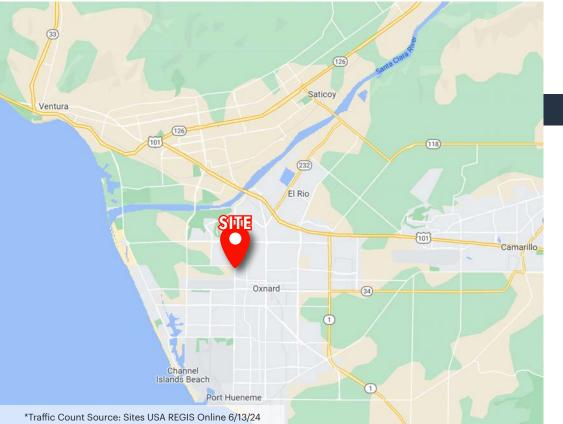
LOCKEHOUSE



CONTACT US (805) 684-7767

Natalie V. Wagner | natalie@lockehouse.com | License #01868161 Mike Hieshima | mike@lockehouse.com | License #00994298







ABOUT OXNARD

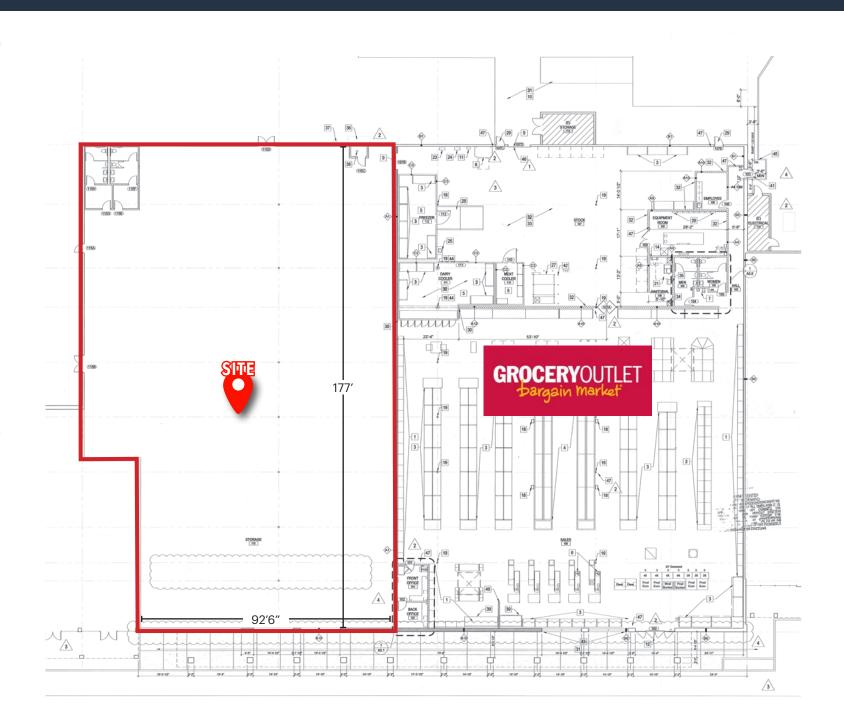
Oxnard is a seaside community located 60 miles northwest of Los Angeles and is the most populated city in Ventura County with over 200,000 people. It is part of the larger Oxnard Plain, which is a hub for agriculture, defense, industry and transportation, including the regional Oxnard Airport. Oxnard is known as the "Strawberry Capital of California."

LOCATION DESCRIPTION

Fremont Square is a 160,000 SF neighborhood shopping center anchored by Grocery Outlet, dd's discounts, Rite Aid, and Dollar Tree. Located at the western edge of Oxnard, the property faces North Ventura Road with good traffic counts and surrounded by residential; it is less than 2 miles from the Oxnard Airport. The site is an excellent opportunity for a larger retailer in the market, or it could be used as a storage/warehouse.

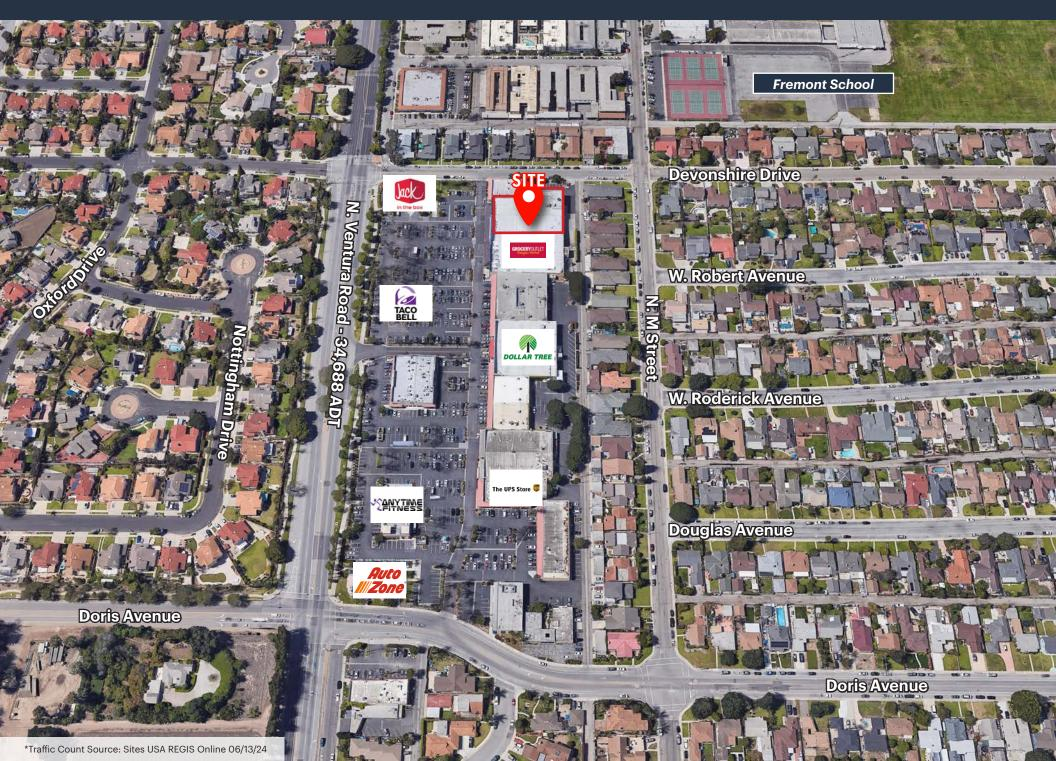
PROPERTY PROFILE

AVAILABLE SPACE	±14,800 SF
TRAFFIC COUNT	N. Ventura Rd. 34,688 ADT
	W. Gonzales Rd. 18,281 ADT
PROPERTY HIGHLIGHTS	 Neighborhood Shopping Center Strong Demographics 8,070 Homes Within 1 Mile 100,000 People in Total Trade Area Contact Agents for More Information



CLOSE UP AERIAL





MARKET AERIAL





DEMOGRAPHICS





POPULATION 1 MILE 3 MILES 5 MILES

27,692 159,831 282,723



ESTIMATED AVERAGE 1 MILE 3 MILES 5 MILES

HOUSEHOLD INCOME \$113,098 \$119,637 \$121,561



TOTAL HOUSEHOLDS 1 MILE 3 MILES 5 MILES

8,030 44,824 84,799



MEDIAN HOME VALUE 1 MILE 3 MILES 5 MILES

\$1,000,000 or **More** 339 2,720 5,654



COLLEGE DEGREE 1 MILE 3 MILES 5 MILES

BACHELOR DEGREE OR 4,297 26,206 51,673



 TOTAL RETAIL
 1 MILE
 3 MILES
 5 MILES

 EXPENDITURES
 \$288.9 M
 \$1.7 B
 \$3.2 B

